

Dislodged/eroded drainage pipe behind
 Oak Summit Apartments (right bank)
 Action/BMP: Repair stormwater pipe



2. Unknown drainage pipe from Oak Summit Apts, possible drainage from indoor pool. Action/BMP: Follow-up with the apartment management.



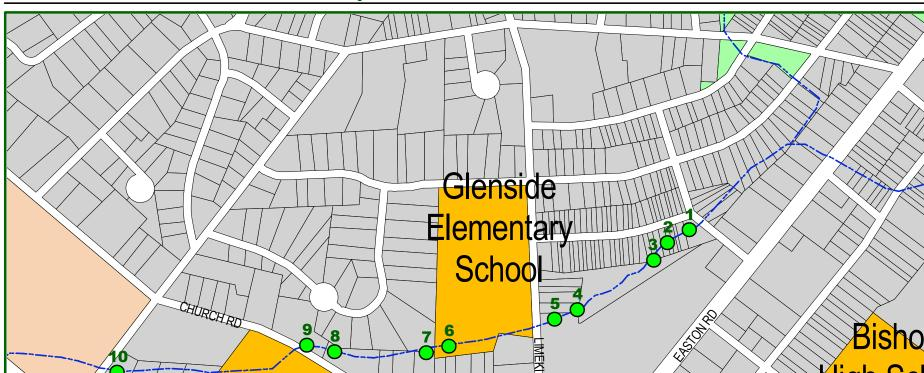
3. Spread of knotweed along left bank Action/BMP: Develop eradication program for knotweed



4. Vertical creek bank behind Oak Summit Apts., scouring of bank and undercutting Action/BMP: Develop a plan for biotechnical streambank restoration



5. Broken concrete bulkhead Action/BMP: Have the township engineer assess the problem and develop solution.



Visual Streambank Assessment

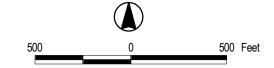
TOOKANY CREEK WATERSHED MANAGEMENT PLAN

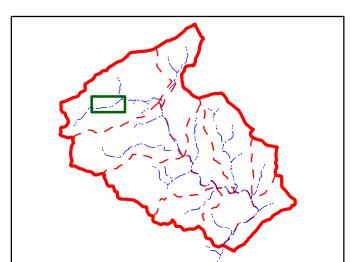
Township of Cheltenham

Holy Sepulchre Cemetery to Abington Township Border

Assessed by the Tookany Creek Watershed Steering Committee Members

Visual Assessment Point





Prepared By:



85 Old Dublin Pike Doylestown, Pa 18901 215-345-7020 www.heritageconservancy.org

> NAM Planning & Design LLC





Funded in part by a grant from the Pennsylvania Department of Conservation and Natural Resources (DCNR) & the Pennsylvania Department of Environmental Protection (PA DEP).



6. Broken/breached concrete collar of sanitary sewer Action/BMP: Have the township engineer assess the problem and develop solution



Arcadia

University

7. Erosion of streambank
Action/BMP: Develop a plan for
biotechnical streambank restoration



8. Discolored water & storm drain from General Patterson Drive Action/BMP:

Follow up on the source of the discharge.



9. Stream bank erosion
Action/BMP:
Develop a plan for biotechnical
streambank restoration



10. Discolored water in deep pool behind Kaname Gardens adjacent to Waverly Road Action/BMP: Follow up with the nursery owner